Amberley

2.5 miles (4km) on lanes and the common. Tarmac and grass with one gradual descent. Not suitable for wheelchairs.

Where is it?

From Stroud take the A46 south towards Nailsworth for two miles (3.2km). After the Old Fleece Inn at Rooksmoor take the second left turn (Culver Hill) climbing for one mile (1.6km) to arrive at the Amberley Inn. There is free roadside parking nearby.

The walk

75m or 246ft

Rodborough.

(GL 5AF)

Directions

This 2.5 miles (4km) walk offers wonderful views across and along the Woodchester Valley. It is not recommended for hand propelled wheelchairs. On the way to the turn around point at the Bear of Rodborough Hotel you are on minor village paths and roads, with

Distance: 4km/2.5 miles with ups and downs of

Start: Amberley by Amberley Inn. SO 849013

To the right of the Amberley Inn, with your back

passes in front of the bus shelter. The path soon

Horse Pub. Just past the font of the pub bear left

and left again at a junction near a former bakery,

Bread Cottage, where you come to the start of a

gradual descent for approximately 250 metres on tarmac. Head on down and after 180 metres you

bear right and after a further 70 metres arrive at

a T-junction, **1** with Hawthorn Cottage opposite.

Here turn right up the road between houses

along a guiet lane with a few ups and downs.

to the school, take a level tarmac path which

crosses a lane and passes to the rear of a

former Wesleyan chapel and on to the Black

Refreshments: Pubs at Amberley and

gentle ups and downs but one steep 250 metre descent. The return is largely level: after a short section of tarmac you walk on grass along the edge of the common. The common is habitat for a variety of birds, butterflies and orchids. This section may be difficult after heavy rain.

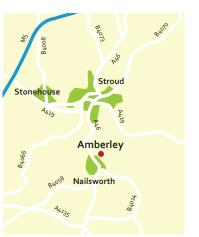
> The lane rises gently to pass the back of the Bear of Rodborough hotel, where you turn right with care, **2** and right again on to a tarmac path beside a busy main road. Facing the traffic go past the hotel car park and climb gently to the common. After the tarmac path deteriorates, 3 bear right away from the road onto grass. You will soon pass Amberley Ridge House and (after gaps in the low earthwork ahead) the entrance to Moor Court.

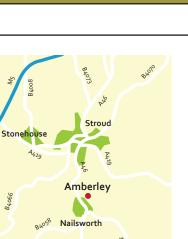
> Continue in the same direction on grass, which may be knobbly and/or wet, towards distant cottages, keeping well to the right of a memorial cross. At the first houses cross a minor lane 4 and soon join another lane which leads to the Black Horse Public House. After passing the pub on your right, bear right and retrace your steps past the chapel to the start.

Refreshments and toilets

The Amberley Inn, the Black Horse Inn and the Bear of Rodborough which can provide ramp access to toilets.



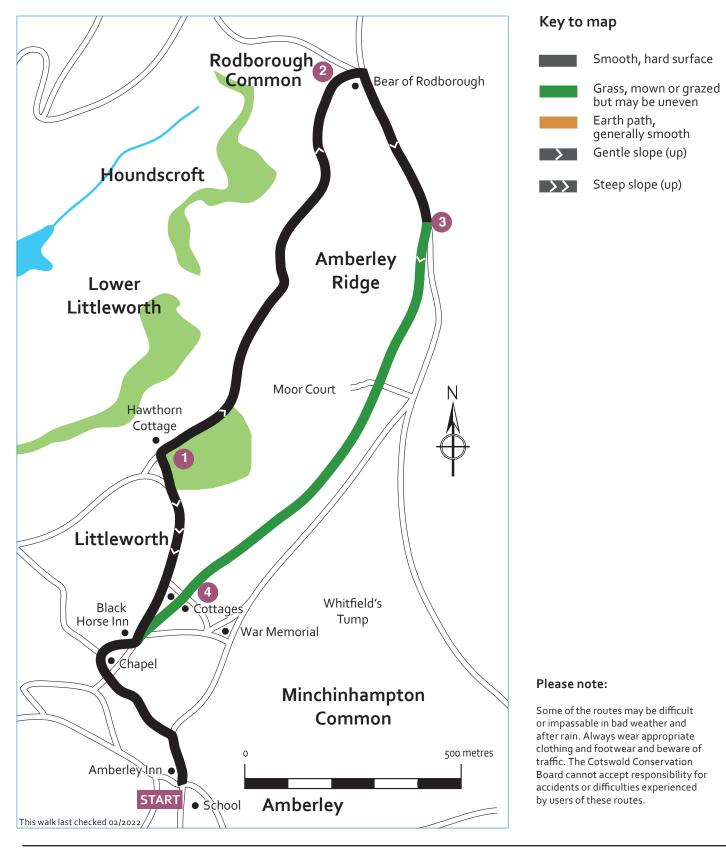




Walks on Wheels - for mobility scooter and children's buggy Amberley



2.5 miles (4km) on lanes and the common. Tarmac and grass with one steep descent. Not suitable for wheelchairs.



a CotswoldsAONB

